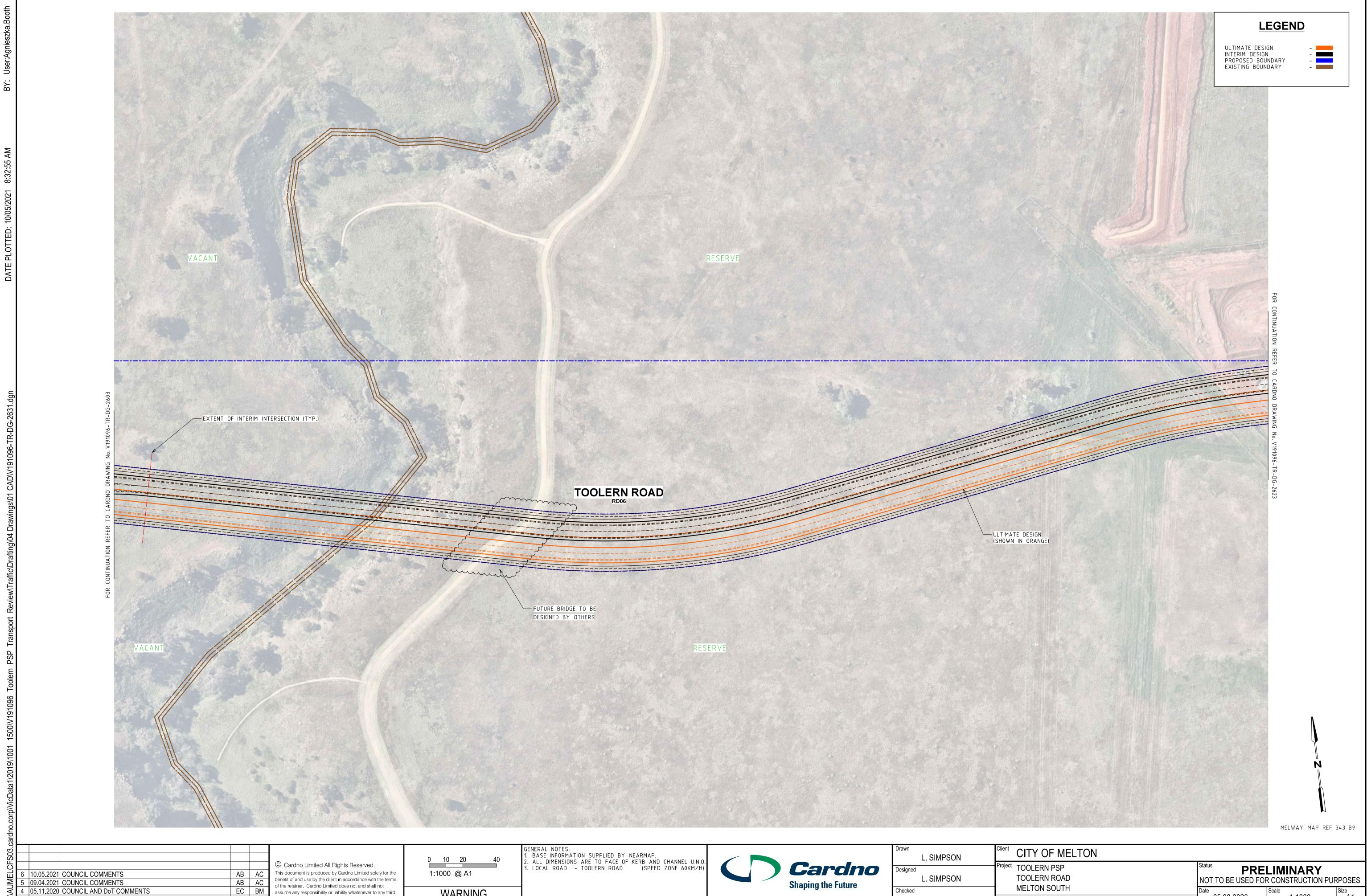
APPENDIX





					© Cardno
6	10.05.2021	COUNCIL COMMENTS	AB	AC	This documer
5	09.04.2021	COUNCIL COMMENTS	AB	AC	benefit of and of the retainer
4	05.11.2020	COUNCIL AND DoT COMMENTS	EC	BM	assume any r
3	05.06.2020	GENERAL AMENDMENTS	LS	ΤM	party arising o
2	03.04.2020	COUNCIL COMMENTS	LS	ΤM	content of this
1	05.03.2020	ISSUED FOR INFORMATION	LS	ТМ	
Rev	Date	Description	Drawn	Appr.	

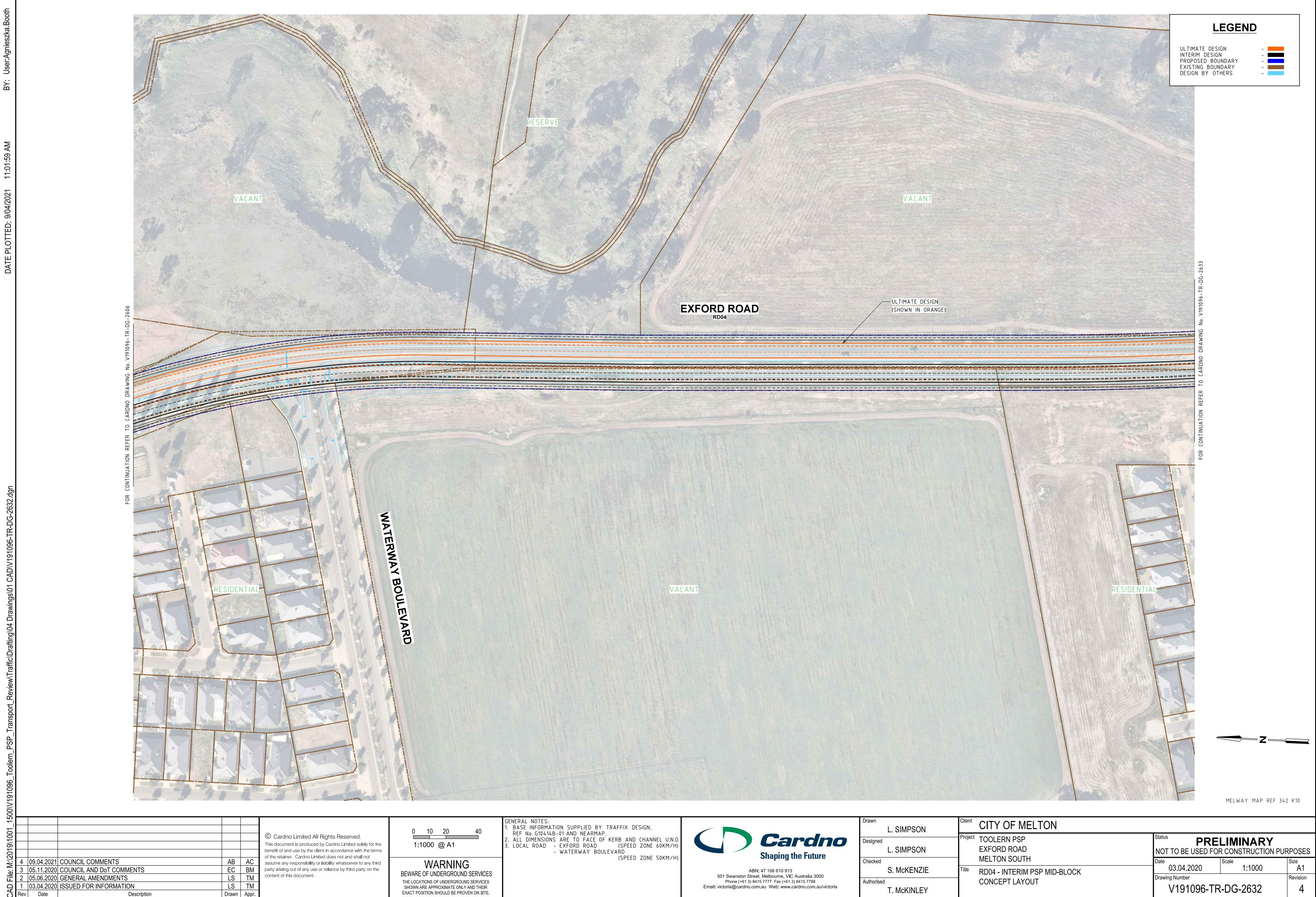
ny responsibility or liability whatsoever to any third ng out of any use or reliance by third party on the this document.

WARNING BEWARE OF UNDERGROUND SERVICES THE LOCATIONS OF UNDERGROUND SERVICES SHOWN ARE APPROXIMATE ONLY AND THEIR EXACT POSITION SHOULD BE PROVEN ON SITE.



Drawn	L. SIMPSON	Client	CITY OF
Desigr		Project	TOOLERN P
Check	L. SIMPSON	_	TOOLERN R MELTON SC
Check	C. SANSTOUPET	Title	RD06 - INTE
Author	rised T. McKINLEY		CONCEPT L

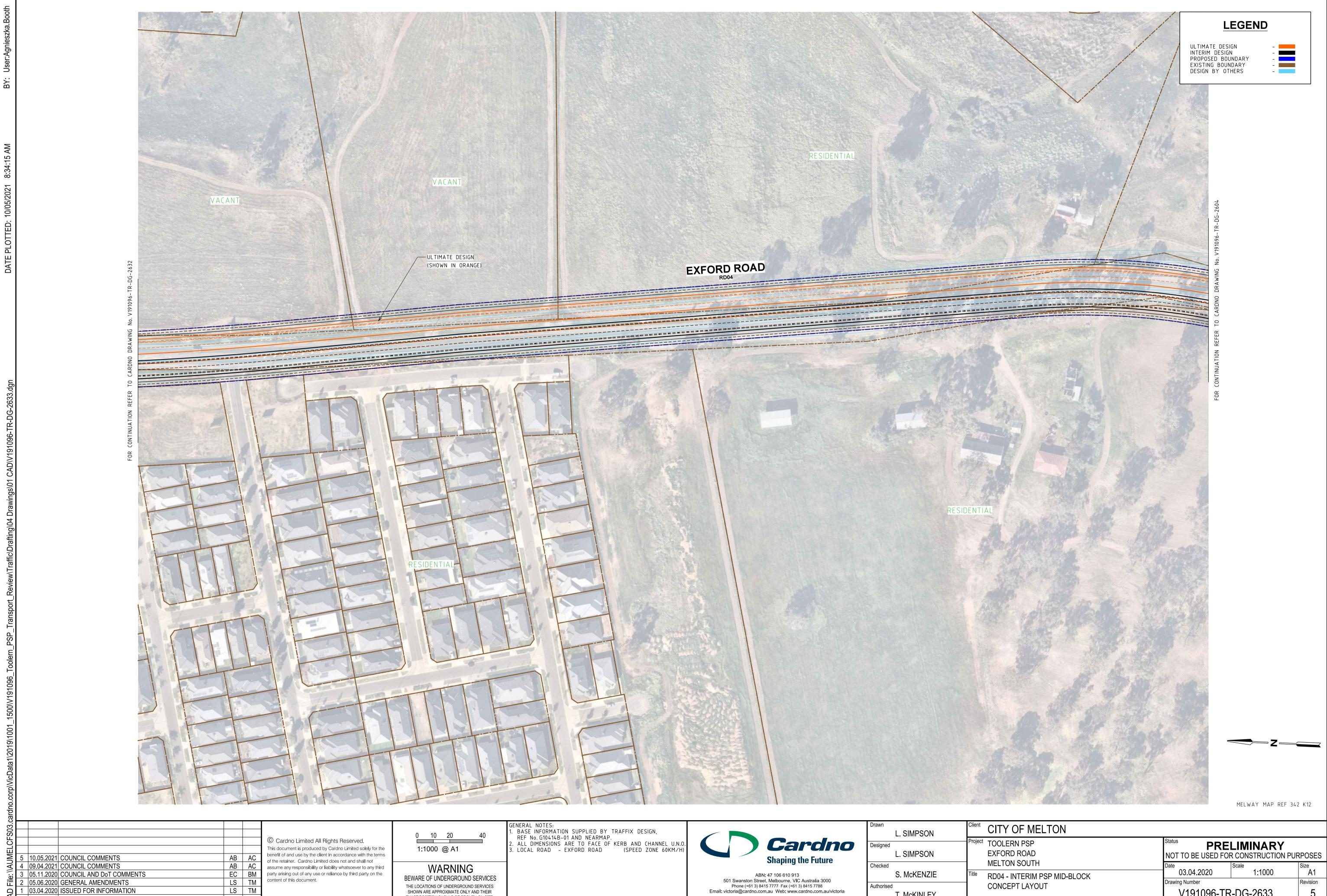
	NOT TO BE USED FOR CONSTRUCTION PURPOSES				
	Date 05.03.2020	Scale 1:1000	Size		
ERIM PSP MID-BLOCK _AYOUT	Drawing Number				
	V191096-TR-DG-2631				



3 2	05.11.2020 05.06.2020	COUNCIL COMMENTS COUNCIL AND DoT COMMENTS GENERAL AMENDMENTS	AB EC LS	AC BM TM	This document is produced by Cardno Limited solely for the benefit of and use by the client in accordance with the terms of the retainer. Cardno Limited does not and shall not assume any responsibility or liability whatsoever to any third party arising out of any use or reliance by third party on the content of this document.	1:1000 @ A1 WARNING BEWARE OF UNDERGROUND SEF THE LOCATIONS OF UNDERGROUND SEF
	03.04.2020	ISSUED FOR INFORMATION Description	LS Drawn	ТМ		THE LOCATIONS OF UNDERGROUND SEF SHOWN ARE APPROXIMATE ONLY AND EXACT POSITION SHOULD BE PROVEN O



L. SIMPSON	onone	CITY OF
Designed	- Project	TOOLERN P
L. SIMPSON		EXFORD RC
Checked	_	MELTON SO
S. McKENZIE	Title	RD04 - INTE
Authorised		CONCEPT L
T. McKINLEY		



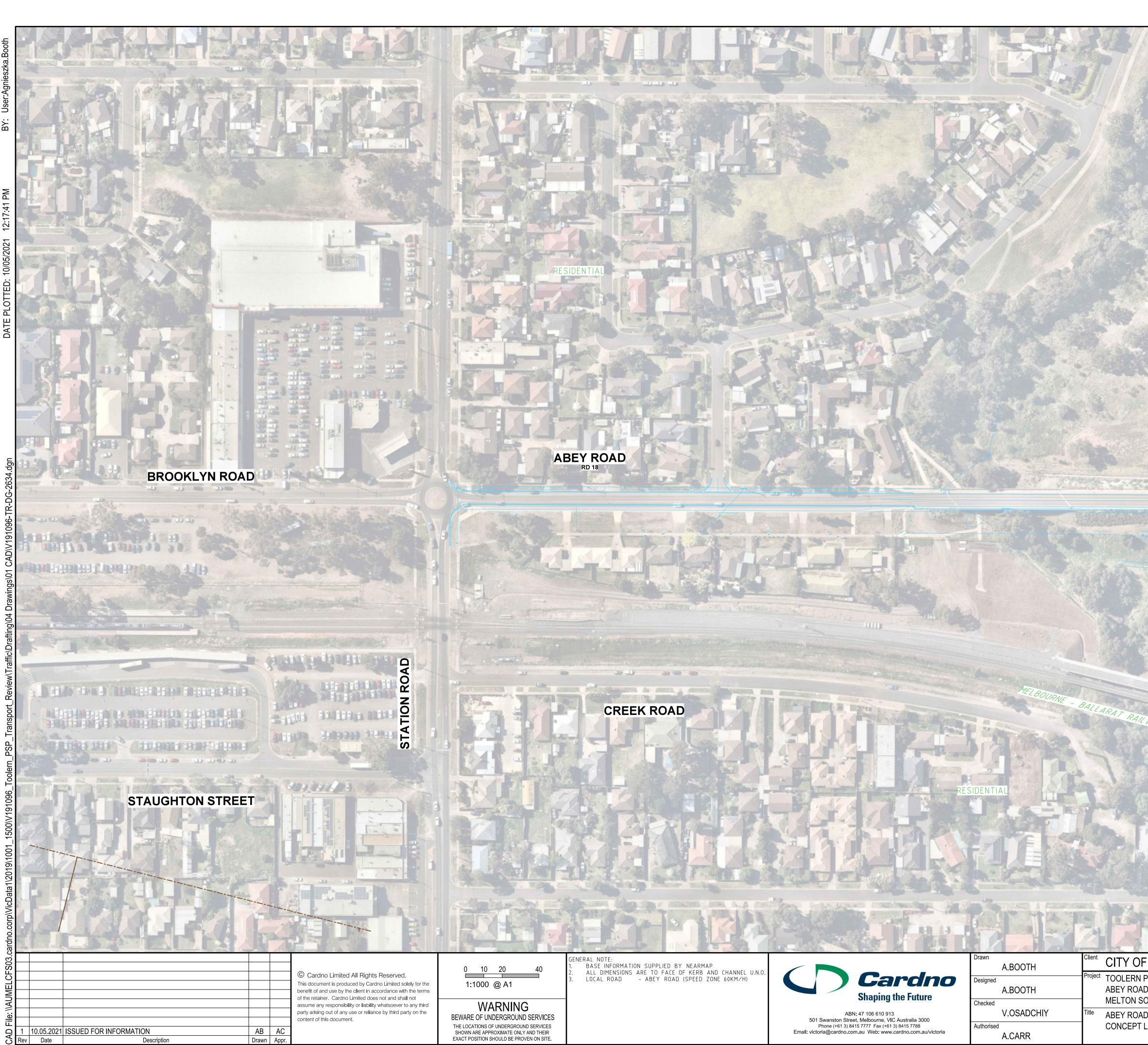
				© Cardno Limited
				This document is produc
10.05.2021	COUNCIL COMMENTS	AB	AC	benefit of and use by the of the retainer. Cardno L
09.04.2021	COUNCIL COMMENTS	AB	AC	assume any responsibilit
05.11.2020	COUNCIL AND DoT COMMENTS	EC	BM	party arising out of any u
05.06.2020	GENERAL AMENDMENTS	LS	ТМ	content of this document
03.04.2020	ISSUED FOR INFORMATION	LS	ТМ	
Date	Description	Drawn	Appr.	
	09.04.2021 05.11.2020 05.06.2020 03.04.2020	10.05.2021 COUNCIL COMMENTS 09.04.2021 COUNCIL COMMENTS 05.11.2020 COUNCIL AND DoT COMMENTS 05.06.2020 GENERAL AMENDMENTS 03.04.2020 ISSUED FOR INFORMATION Date Description	09.04.2021COUNCIL COMMENTSAB05.11.2020COUNCIL AND DoT COMMENTSEC05.06.2020GENERAL AMENDMENTSLS03.04.2020ISSUED FOR INFORMATIONLS	09.04.2021COUNCIL COMMENTSABAC05.11.2020COUNCIL AND DoT COMMENTSECBM05.06.2020GENERAL AMENDMENTSLSTM03.04.2020ISSUED FOR INFORMATIONLSTM

CAD


use or reliance by third party on the nt.

BEWARE OF UNDERGROUND SERVICES THE LOCATIONS OF UNDERGROUND SERVICES SHOWN ARE APPROXIMATE ONLY AND THEIR EXACT POSITION SHOULD BE PROVEN ON SITE.

L. SIMP	SON	CITY OF MELTON			
Designed L. SIMP	Project	EXFORD ROAD	Status NOT TO BE	PRELIMINAR USED FOR CONSTRUCT	
Checked S. McKE	NZIF Title		Date 03.04.2	020 Scale 1:1000	Size A1
Authorised		RD04 - INTERIM PSP MID-BLOCK CONCEPT LAYOUT	Drawing Number	Drawing Number I V191096-TR-DG-2633	



	LEGEND ULTIMATE DESIGN - INTERIM DESIGN - PROPOSED BOUNDARY - EXISTING BOUNDARY -	
VACANT		
		FOR CONTINUATION REFER TO C
		CARDNO DRAWING No. V191096-TR-DG-2616
THATE		
F MELTON PSP	MELWAY MAP REF 343 C2 Status PRELIMINARY	2
AD / ABEY BRIDGE OUTH AD BRIDGE LAYOUT	NOT TO BE USED FOR CONSTRUCTION PURFDateScale10.05.20211:1000	POSES Size A3 Revision 1



Rev Date

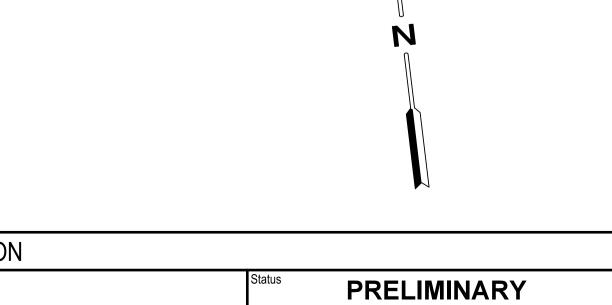
Description

Drawn Appr.

A.CARR

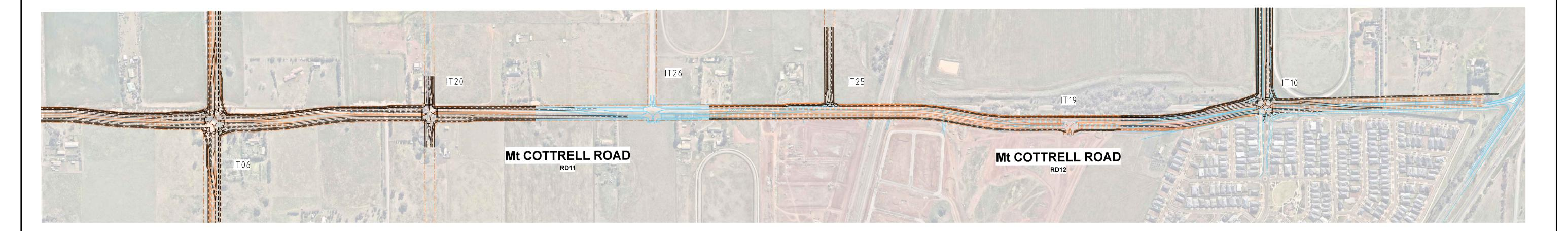
Email: victoria@cardno.com.au Web: www.cardno.com.au/victoria

OUTH Date 10.12.2021 Drawing Number Drawing Number Date Drawing Number Drawing Nu					
ULTIMATE PSP 10.12.2021 1:7500	Status PRELIMINARY NOT TO BE USED FOR CONSTRUCTION PURPOSES				
Drawing Number	e A1				
V191096-TR-DG-2635	vision 3				



0

Ш



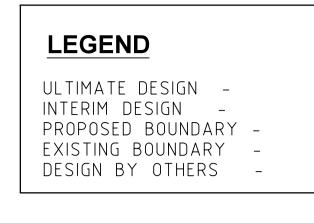
2019\1001_15						© Cardno Limited All Rights Reserved. This document is produced by Cardno Limited solely for the benefit of and use by the client in accordance with the terms of the retainer. Cardno Limited does not and shall not	0 50 100 200 1:5000 @ A1
AD File M	2	01.03.2021 10.12.2021	COUNCIL COMMENTS COUNCIL COMMENTS ISSUED FOR INFORMATION Description	AB AB AB Drawn	AC AC AC Appr.	assume any responsibility or liability whatsoever to any third party arising out of any use or reliance by third party on the content of this document.	WARNING BEWARE OF UNDERGROUND SERVICES THE LOCATIONS OF UNDERGROUND SERVICES SHOWN ARE APPROXIMATE ONLY AND THEIR EXACT POSITION SHOULD BE PROVEN ON SITE.

GENERAL NOTE: 1. BASE INFORMATION SUPPLIED BY NEARMAP 2. ALL DIMENSIONS ARE TO FACE OF KERB AND CHANNEL U.N.O. 3. DECLARED MAIN ROAD - Mt COTTRELL ROAD (SPEED ZONE 80KM/H) LOCAL ROAD - PROPOSED CONNECTOR (SPEED ZONE 50KM/H)



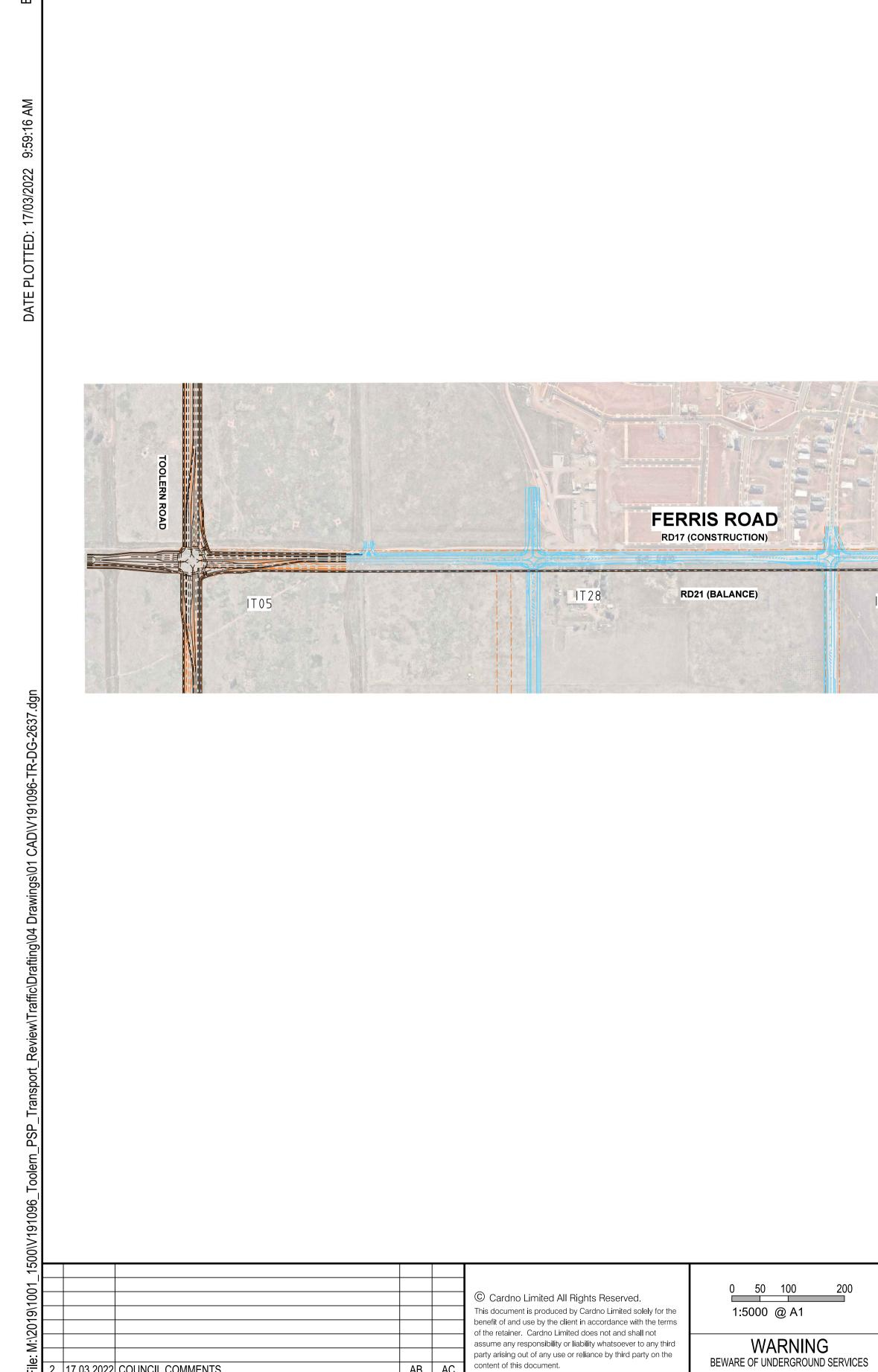
Drawn A.BOOTH	Client CITY OF MELTON	
Designed A.BOOTH	Project TOOLERN PSP Mt COTTRELL ROAD	Status PRELIMINARY NOT TO BE USED FOR CONSTRUCTION PURPOSES
Checked V.OSADCHIY	Title INTERIM / ULTIMATE PSP	Date Scale Size 10.12.2021 1:5000 A1
Authorised A.CARR	CONCEPT LAYOUT	Drawing Number Revision V191096-TR-DG-2636 3

ABN: 47 106 610 913 501 Swanston Street, Melbourne, VIC Australia 3000 Phone (+61 3) 8415 7777 Fax (+61 3) 8415 7788 Email: victoria@cardno.com.au Web: www.cardno.com.au/victoria

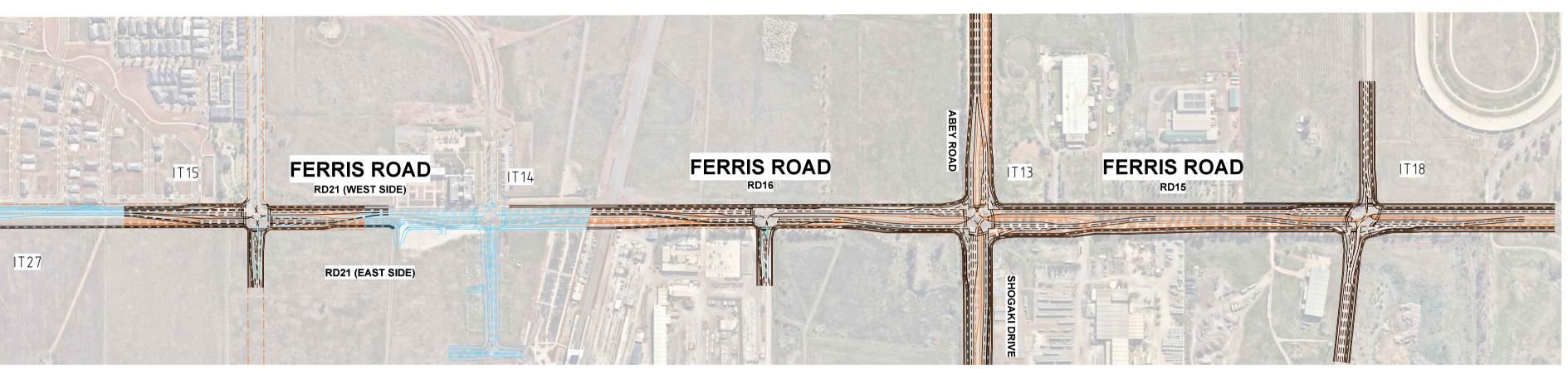








					© Cardno Limited All Rights Reserved. This document is produced by Cardno Limited solely for the benefit of and use by the client in accordance with the terms of the retainer. Cardno Limited does not and shall not	0 50 100 200 1:5000 @ A1
					assume any responsibility or liability whatsoever to any third	WARNING
					party arising out of any use or reliance by third party on the	BEWARE OF UNDERGROUND SERVICES
2	17.03.2022	COUNCIL COMMENTS	AB	AC	content of this document.	THE LOCATIONS OF UNDERGROUND SERVICES
1	10.12.2021	ISSUED FOR INFORMATION	AB	AC		SHOWN ARE APPROXIMATE ONLY AND THEIR
Rev	Date	Description	Drawn	Appr.		EXACT POSITION SHOULD BE PROVEN ON SITE.




BENERAL NOTE: BASE INFORMATION SUPPLIED BY NEARMAP ALL DIMENSIONS ARE TO FACE OF KERB AND CHANNEL U.N.O. DECLARED MAIN ROAD – FERRIS ROAD (SPEED ZONE 60KM/H) LOCAL ROAD – PROPOSED CONNECTOR (SPEED ZONE 50KM/H)

GENERAL NOTE:



ABN: 47 106 610 913 501 Swanston Street, Melbourne, VIC Australia 3000 Phone (+61 3) 8415 7777 Fax (+61 3) 8415 7788 Email: victoria@cardno.com.au Web: www.cardno.com.au/victoria

Drawn A.BOOTH	Client CITY OF MELTON			
Designed A.BOOTH	Project TOOLERN PSP FERRIS ROAD MELTON SOUTH Title INTERIM / ULTIMATE PSP	Status PRELIMINARY NOT TO BE USED FOR CONSTRUCTION PURPOSES		
Checked V.OSADCHIY		Date Scale Size A1		
Authorised A.CARR	CONCEPT LAYOUT	Drawing Number Revision V191096-TR-DG-2637 2		



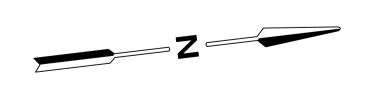
LEGEND

ULTIMATE DESIGN -

EXISTING BOUNDARY

DESIGN BY OTHERS

INTERIM DESIGN -PROPOSED BOUNDARY -



					© Cardno Limited All Rights Reserved. This document is produced by Cardno Limited solely for the	0 50 100 200 1:5000 @ A1
2	17.03.2022	COUNCIL COMMENTS	AB	AC	benefit of and use by the client in accordance with the terms of the retainer. Cardno Limited does not and shall not assume any responsibility or liability whatsoever to any third party arising out of any use or reliance by third party on the content of this document.	WARNING BEWARE OF UNDERGROUND SERVICES THE LOCATIONS OF UNDERGROUND SERVICES
1 Rev		ISSUED FOR INFORMATION Description	AB Drawn	AC Appr.	AC SHOWN ARE APPROXIM	



GENERAL NOTE: BASE INFORMATION SUPPLIED BY NEARMAP ALL DIMENSIONS ARE TO FACE OF KERB AND CHANNEL U.N.O. DECLARED MAIN ROAD - SHOGAKIROAD (SPEED ZONE 80KM/H) MAIN ROAD - ABEY ROAD (SPEED ZONE 60KM/H)



CITY OF MELTON Drawn A.BOOTH roject TOOLERN P Designed ABEY ROAD A.BOOTH MELTON SO Checked V.OSADCHIY INTERIM / UL e CONCEPT LA Authorised A.CARR

ABN: 47 106 610 913 501 Swanston Street, Melbourne, VIC Australia 3000 Phone (+61 3) 8415 7777 Fax (+61 3) 8415 7788 Email: victoria@cardno.com.au Web: www.cardno.com.au/victoria

- MELION						
PSP D / SHOGAKI DRIVE	Status PRELIMINARY NOT TO BE USED FOR CONSTRUCTION PURPO					
OUTH JLTIMATE PSP	Date 10.12.2021	Scale 1:5000	Size A1			
LAYOUT	Drawing Number V191096-TR	Revision 2				

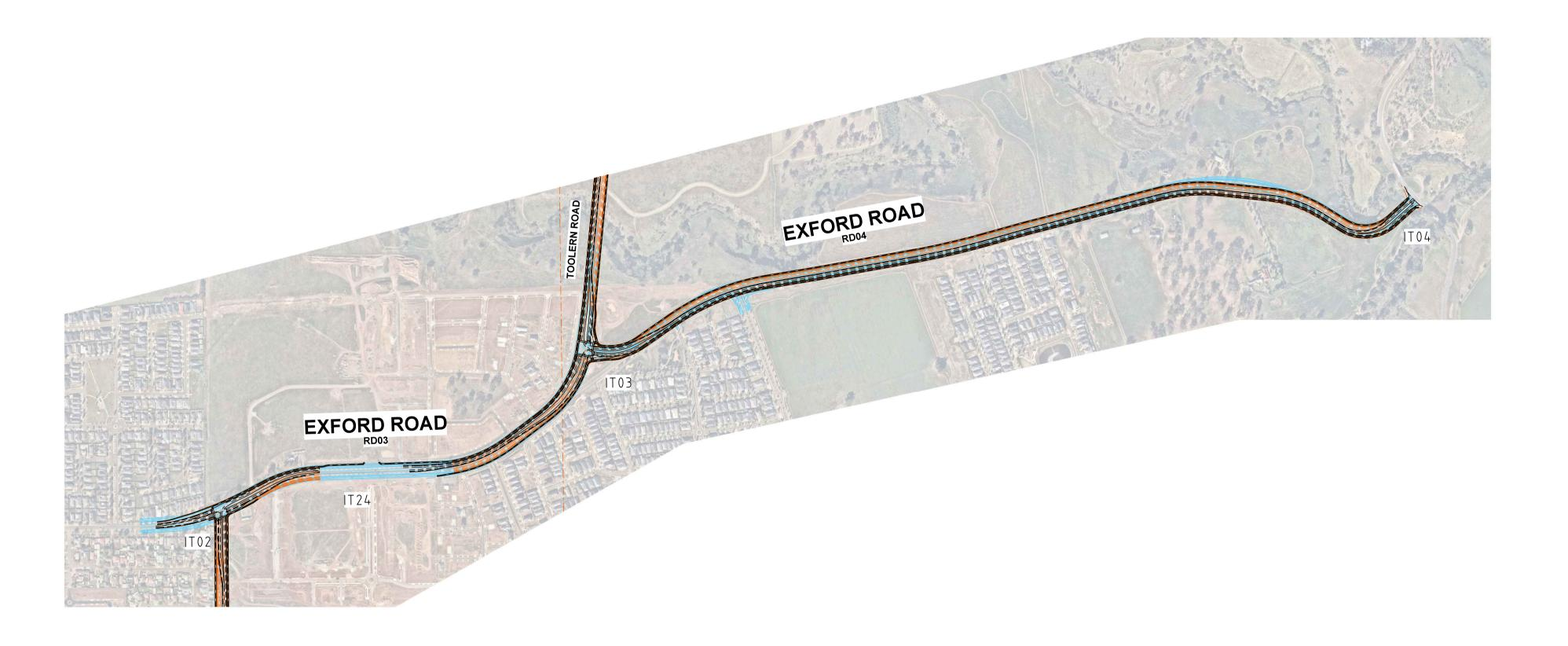
Ν





B

2019\1001_15						© Cardno Limited All Rights Reserved. This document is produced by Cardno Limited solely for the benefit of and use by the client in accordance with the terms of the retainer. Cardno Limited does not and shall not	0 75 15 300
Σ						assume any responsibility or liability whatsoever to any third party arising out of any use or reliance by third party on the	WARNING BEWARE OF UNDERGROUND SERVICES
File:	2	17.03.2022	COUNCIL COMMENTS	AB	AC	content of this document.	THE LOCATIONS OF UNDERGROUND SERVICES
Q	1	10.12.2021	ISSUED FOR INFORMATION	AB	AC		SHOWN ARE APPROXIMATE ONLY AND THEIR
CA	Rev	Date	Description	Drawn	Appr.		EXACT POSITION SHOULD BE PROVEN ON SITE.



GENERAL NOTE: 1. BASE INFORMATION SUPPLIED BY NEARMAP 2. ALL DIMENSIONS ARE TO FACE OF KERB AND CHANNEL U.N.O. 3. DECLARED MAIN ROAD – EXFORD ROAD (SPEED ZONE 60KM/H) LOCAL ROAD – PROPOSED CONNECTOR (SPEED ZONE 60KM/H)



Drawn A.BOOTH	Client CITY OF MELTON			
Designed A.BOOTH	Project TOOLERN PSP EXFORD ROAD	Status PRELIMINARY NOT TO BE USED FOR CONSTRUCTION PURPOSES		
Checked V.OSADCHIY	Title INTERIM / ULTIMATE PSP	Date Scale Size A1		
Authorised A.CARR	CONCEPT LAYOUT	Drawing Number Revision V191096-TR-DG-2639 2		

ABN: 47 106 610 913 501 Swanston Street, Melbourne, VIC Australia 3000 Phone (+61 3) 8415 7777 Fax (+61 3) 8415 7788 Email: victoria@cardno.com.au Web: www.cardno.com.au/victoria



ULTIMATE DESIGN -INTERIM DESIGN -PROPOSED BOUNDARY -EXISTING BOUNDARY -DESIGN BY OTHERS -



